


T066 - Carica papaya 番木瓜 (Fell)



T067- Artocarpus heterophyllus 菠蘿蜜 (Fell)







DRAWING TITLE LEGEND MAY 2024 TREE SURVEY PHOTO RECORD DRAWN JOB TITLE Job TITLE Application for Permission Under Section 16 of the Town Planning Ordinance (Cap. 131) for Proposed Comprehensive Development including Flats, Retail and Community Facilities and Minor Relaxation of Plot Ratio and Building Height Restriction in "Comprehensive Development Area" Zone at Various Lots in S.D.4 and Adjoining Government Land, Kau Wa Keng, Kwai Chung TL CHECKED RH APPROVED CY



T068 - Artocarpus heterophyllus 菠蘿蜜 (Fell)




T070- Artocarpus heterophyllus 菠蘿蜜 (Fell)



T069 - Artocarpus heterophyllus 菠蘿蜜 (Fell)



T071- Artocarpus heterophyllus 菠蘿蜜 (Fell)



T072 - Artocarpus heterophyllus 菠蘿蜜 (Fell)



T074 - Macaranga tanarius 血桐 (Fell)

T075 - Carica papaya 番木瓜 (Fell)



O. SCALE AND ORIENT	TA
tion for Permission U g Ordinance (Cap. 13	
oment including Flats nor Relaxation of Plot tion in "Comprehensiv	i, I t F
Lots in S.D.4 and Ad	
ng, Kwai Chung	-
	Lots in S.D.4 and Ad

LEGEND

T073 - Artocarpus heterophyllus 菠蘿蜜 (Fell)





TATION

Under Section 16 of the Town 131) for Proposed Comprehensive ts, Retail and Community Facilities of Ratio and Building Height sive Development Area" Zone at djoining Government Land, Kau







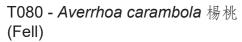
	DRAWING TITLE		DATE	FIGURE NO.	SCALE AND ORIENTAT	
	TREE SURVEY	PHOTO RECORD	MAY 2024			
			DRAWN	JOB TITLE		
	TL		or Permission Und dinance (Cap. 131)			
			CHECKED RH	Development including Fla and Minor Relaxation of P Restriction in "Comprehen		
			APPROVED		in S.D.4 and Adjoi	
		CY	Wa Keng, K	,		

LEGEND

Restricted Root Flare

> Under Section 16 of the Town 31) for Proposed Comprehensive s, Retail and Community Facilities t Ratio and Building Height ive Development Area" Zone at djoining Government Land, Kau





LEGEND



T081 - Cinnamomum camphora 樟樹

DRAWING TITLE		DATE	FIGURE NO.	SCALE AND ORIENTATION
TREE SURVEY	PHOTO RECORD	MAY 2024		
		DRAWN	JOB TITLE	
				or Permission Under Sed dinance (Cap. 131) for P
		CHECKED RH	Developmen and Minor Re	t including Flats, Retail a elaxation of Plot Ratio ar "Comprehensive Devel
				in S.D.4 and Adjoining G
			Wa Keng, Ku	



ection 16 of the Town Proposed Comprehensive and Community Facilities and Building Height elopment Area" Zone at Government Land, Kau




T082 - *Microcos nervosa* 布渣葉 (Fell)



T085 - *llex rotunda* 鐵冬青 (Fell)

LEGEND



T083 - *Microcos nervosa* 布渣葉 (Fell)



___ _ __ _ _ _ _

T084 - Cinnamomum camphora 樟樹 (Fell)



Whole View



DRAWING TITLE		DATE	FIGURE NO.	SCALE AND ORIENTATION		
TREE SURVEY PHOTO RECORD		MAY 2024				
		DRAWN	JOB TITLE			
		TL	Application for Permission Planning Ordinance (Cap			
		CHECKED RH	Development including Fla and Minor Relaxation of P Restriction in "Comprehen			
		APPROVED	1	in S.D.4 and Adjoir		
		CY	Wa Keng, Ku	,		



Under Section 16 of the Town 31) for Proposed Comprehensive s, Retail and Community Facilities t Ratio and Building Height ve Development Area" Zone at djoining Government Land, Kau



T086 - *Dimocarpus longan* 龍眼 (Fell)



 DRAWING TITLE TREE SURVEY PHOTO RECORD
 DATE MAY 2024
 FIGURE NO.
 SCALE AND ORIENTATION

 DRAWN TL
 DRAWN TL
 DRAWN TL
 JOB TITLE Application for Permission Under Section 16 of the Town Planning Ordinance (Cap. 131) for Proposed Comprehensive Development including Flats, Retail and Community Facilities and Minor Relaxation of Plot Ratio and Building Height Restriction in "Comprehensive Development Area" Zone at Various Lots in S.D.4 and Adjoining Government Land, Kau Wa Keng, Kwai Chung

T087 - Ilex rotunda 鐵冬青

LEGEND



ARUP

T088 - Mangifera indica 芒果 (Fell)




Trunk

T089 - Aglaia odorata 米仔蘭

(Fell)

DRAWING TITLE		DATE	FIGURE NO.	SCALE AND ORIENTAT	
TREE SURVEY	PHOTO RECORD	MAY 2024			
		DRAWN	JOB TITLE		
		TL	Application for Permissi Planning Ordinance (Ca		
		CHECKED RH	Developmen and Minor R	it including Flats, R elaxation of Plot R "Comprehensive	
		APPROVED		in S.D.4 and Adjoi	
		CY	Wa Keng, Ku	,	

LEGEND





T090 - Aglaia odorata 米仔蘭 (Fell)



T092 - Artocarpus heterophyllus 菠蘿蜜 (Fell)



LEGEND

T091 - Citrus maxima 柚子 (Fell)



T093 - Citrus maxima 柚子 (Fell)



RAWING TITLE

TREE SURVEY PHOTO RECORD

T094 - Carica papaya 番木瓜 (Fell)



T096 - Zanthoxylum avicennae 簕欓花椒 (Fell)



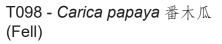
DATE	FIGURE NO.	SCALE AND ORIENT	
MAY 2024			
DRAWN	JOB TITLE		
TL		or Permission Ur linance (Cap. 13	
CHECKED RH	Development including Fla and Minor Relaxation of P Restriction in "Comprehen		
APPROVED		in S.D.4 and Adj	
CY	Wa Keng, Kv	vai Chung	

T095 - Carica papaya 番木瓜 (Fell)



T097 - Macaranga tanariuts 血桐 (Fell)







T100 - Macaranga tanariusa 血桐 (Fell)



T099 - Macaranga tanarius 血桐 (Fell)



T101 - Ficus variegata 青果榕 (Fell)



T102 - Ficus variegata 青果榕 (Fell)





DRAWING TITLE	DATE	FIGURE NO.	SCALE AND ORIENTAT		
TREE SURVEY PHOTO RECORD	MAY 2024				
	DRAWN	JOB TITLE			
	TL		Application for Permission Un Planning Ordinance (Cap. 131		
	CHECKED RH	Development and Minor Re	t including Flats, F elaxation of Plot R "Comprehensive		
	APPROVED		in S.D.4 and Adjo		
	CY	Wa Keng, Kw	vai Chung		

LEGEND

T103 - Ficus virens 大葉榕 (Fell)



ATION

Under Section 16 of the Town 31) for Proposed Comprehensive s, Retail and Community Facilities t Ratio and Building Height ive Development Area" Zone at djoining Government Land, Kau



T105 - *Mangifera indica* 芒果 (Fell)



DRAWING TITLE		DATE	FIGURE NO.	SCALE AND ORIENTATION
TREE SURVEY	PHOTO RECORD	MAY 2024		
		DRAWN	JOB TITLE	
				or Permission Under Section 16 linance (Cap. 131) for Proposed
		CHECKED RH	Development and Minor Re	t including Flats, Retail and Cor elaxation of Plot Ratio and Build "Comprehensive Development
				in S.D.4 and Adjoining Governr
		CY	Wa Keng, Kv	vai Chung

LEGEND



T108 - Dimocarpus longan 龍眼 (Retain)

T111 - Ficus hispida 對葉榕 (Retain)



Trunk Base

Trunk Base

T109 - Araucaria heterophylla 異葉南洋杉 (Fell)






DRAWING TITLE		DATE	FIGURE NO.	SCALE AND ORIENTAT		
TREE SURVEY PHOTO RECORD		IREE SURVEY PHOTO RECORD		MAY 2024		
		DRAWN	JOB TITLE			
			Application for Permissio Planning Ordinance (Car			
		CHECKED RH	Developmen and Minor Re	t including Flats, F elaxation of Plot R "Comprehensive		
		APPROVED	1	in S.D.4 and Adjo		
		CY	Wa Keng, Kv	,		

LEGEND

Under Section 16 of the Town 31) for Proposed Comprehensive s, Retail and Community Facilities t Ratio and Building Height ive Development Area" Zone at djoining Government Land, Kau

ARUP

T114 - Ficus variegata 青果榕 (Fell)



LEGEND	DRAWING TITLE		DATE	FIGURE NO.	SCALE AND ORIENTAT
	TREE SURVEY	PHOTO RECORD	MAY 2024		
			DRAWN	JOB TITLE	
			TL		or Permission Uno dinance (Cap. 131
			CHECKED RH	Development and Minor Re	t including Flats, F elaxation of Plot R "Comprehensive
			APPROVED		in S.D.4 and Adjo
			CY	Wa Keng, Kv	wai Chung

Under Section 16 of the Town 31) for Proposed Comprehensive s, Retail and Community Facilities t Ratio and Building Height ve Development Area" Zone at djoining Government Land, Kau



T116 - Leucaena leucocephala 銀合歡 (Fell)

LEGEND



DRAWING TITLE DATE FIGURE NO. SCALE AND ORIENTATION MAY 2024 TREE SURVEY PHOTO RECORD DRAWN JOB TITLE Application for Permission Under Section 16 of the Town Planning Ordinance (Cap. 131) for Proposed Comprehensive Development including Flats, Retail and Community Facilities and Minor Relaxation of Plot Ratio and Building Height Restriction in "Comprehensive Development Area" Zone at Various Lots in S.D.4 and Adjoining Government Land, Kau Wa Keng, Kwai Chung TL CHECKED RH APPROVED CY

Trunk

MAR 20

T117 - Sterculia lanceolata 假蘋婆

(Fell)





T120 - *Microcos nervosa* 布渣葉 (Fell)



Trunk Base

Trunk

LEGEND

T121 - *Ficus subpisocarpa* 筆管榕 (Fell)



Trunk

DRAWING TITLE		DATE	FIGURE NO.	SCALE AND ORIENTAT		
TREE SURVEY PHOTO REC	ORD	MAY 2024				
		DRAWN	JOB TITLE			
		TL	Application for Permission Planning Ordinance (Cap.			
		CHECKED RH	Development and Minor Re	t including Flats, R elaxation of Plot Ra "Comprehensive		
		APPROVED CY	Various Lots in S.D.4 and Wa Keng, Kwai Chung			

Trunk Base

NTATION

Under Section 16 of the Town 31) for Proposed Comprehensive s, Retail and Community Facilities t Ratio and Building Height ive Development Area" Zone at djoining Government Land, Kau



T122 - Sterculia lanceolata 假蘋婆 (Fell)

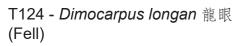


T123 - Microcos nervosa 布渣葉

LEGEND	DRAWING TITLE		DATE	FIGURE NO.	SCALE AND ORIENTATIO
	TREE SURVEY	PHOTO RECORD	MAY 2024		
			DRAWN	JOB TITLE	
			TL		for Permission Unde rdinance (Cap. 131)
			CHECKED RH	Developmen and Minor R	nt including Flats, Re Relaxation of Plot Ra in "Comprehensive D
			APPROVED		s in S.D.4 and Adjoin
			CY	Wa Keng, K	

der Section 16 of the Town) for Proposed Comprehensive Retail and Community Facilities Ratio and Building Height Development Area" Zone at ining Government Land, Kau






LEGEND



DRAWING TITLE		DATE	FIGURE NO.	SCALE AND OR
TREE SURVEY	PHOTO RECORD	MAY 2024		
		DRAWN	JOB TITLE	
		CHECKED RH	Development and Minor Re	it including FI elaxation of F
		APPROVED		
		CY		
			TREE SURVEY PHOTO RECORD MAY 2024 DRAWN TL CHECKED RH APPROVED	TREE SURVEY PHOTO RECORD MAY 2024 DRAWN TL Application fo Planning Orc CHECKED RH APPROVED APPROVED MAY 2024 DRAWN JOB TITLE Application fo Planning Orc Restriction in Various Lots

T125 - Sterculia lanceolataa 假蘋婆 (Fell)



ORIENTATION

ssion Under Section 16 of the Town Cap. 131) for Proposed Comprehensive g Flats, Retail and Community Facilities of Plot Ratio and Building Height ehensive Development Area" Zone at and Adjoining Government Land, Kau



T126 - Macaranga tanarius 血桐 (Fell)



Trunk

T127 - Microcos nervosa 布渣葉

DRAWING TITLE		DATE	FIGURE NO.	SCALE AND ORIENTATION
TREE SURVEY	PHOTO RECORD	MAY 2024		
		DRAWN	JOB TITLE	
		TL		or Permission Under linance (Cap. 131) fo
		CHECKED RH	Development and Minor Re	t including Flats, Ret elaxation of Plot Rati "Comprehensive De
		APPROVED		in S.D.4 and Adjoini
		CY	Wa Keng, Kv	vai Chung

LEGEND



nder Section 16 of the Town 1) for Proposed Comprehensive Retail and Community Facilities Ratio and Building Height e Development Area" Zone at oining Government Land, Kau



T128 - *Microcos nervosa* 布渣葉 (Fell)

LEGEND



 DRAWING TITLE
 DATE
 FIGURE NO.
 SCALE AND ORIENTATION

 TREE SURVEY PHOTO RECORD
 MAY 2024
 JOB TITLE

 DRAWN
 JOB TITLE
 Application for Permission Under Section 16 of the Town

 Planning Ordinance (Cap. 131) for Proposed Comprehensive
 Development including Flats, Retail and Community Facilities and Minor Relaxation of Plot Ratio and Building Height

 RH
 APPROVED
 Restriction in "Comprehensive Development Area" Zone at Various Lots in S.D.4 and Adjoining Government Land, Kau

 Various Lots in S.D.4 and Adjoining Government Land, Kau
 Wa Keng, Kwai Chung

T129 - Dimocarpus longan 龍眼

(Fell)



Trunk Base



T130 - *Sterculia lanceolata* 假蘋婆 (Fell)

LEGEND



 DRAWING TITLE
 DATE
 FIGURE NO.
 SCALE AND ORIENTATION

 TREE SURVEY PHOTO RECORD
 DRAWN
 JOB TITLE
 Application for Permission Under Section 16 of the Town

 DRAWN
 TL
 Application for Permission Under Section 16 of the Town
 Planning Ordinance (Cap. 131) for Proposed Comprehensive

 CHECKED
 RH
 Development including Flats, Retail and Community Facilities and Minor Relaxation of Plot Ratio and Building Height

 APPROVED
 CY
 Various Lots in S.D.4 and Adjoining Government Land, Kau

T131 - Sterculia lanceolata 假蘋婆

(Fell)





T132 - Ficus microcarpa 細葉榕 (Fell)



Trunk

	DRAWING TITLE		DATE	FIGURE NO.	SCALE AND ORIENTAT	
TREE SURVEY PHOTO RECORD		PHOTO RECORD	MAY 2024			
			DRAWN	JOB TITLE		
			TL	Application for Permission Un Planning Ordinance (Cap. 13		
			CHECKED RH	Developmen and Minor R	nt including Flats, R elaxation of Plot R n "Comprehensive	
		APPROVED	Various Lots in S.D.4 and A Wa Keng, Kwai Chung			
		CY				

T135 - Sterculia lanceolata 假蘋婆

LEGEND



TION

Under Section 16 of the Town 31) for Proposed Comprehensive s, Retail and Community Facilities t Ratio and Building Height ive Development Area" Zone at djoining Government Land, Kau



T136 - Microcos nervosa 布渣葉 (Fell)



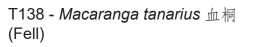
T137 - Microcos nervosa 布渣葉

	DRAWING TITLE		DATE	FIGURE NO.	SCALE AND ORIENTATION
	TREE SURVEY	PHOTO RECORD	MAY 2024		
			DRAWN	JOB TITLE	
		TL	Application for Permission Un Planning Ordinance (Cap. 13: Development including Flats, and Minor Relaxation of Plot f Restriction in "Comprehensive		
		CHECKED RH			
			APPROVED		in S.D.4 and Adjoir
			CY	Wa Keng, Kv	vai Chung

LEGEND

Under Section 16 of the Town 31) for Proposed Comprehensive s, Retail and Community Facilities t Ratio and Building Height ve Development Area" Zone at djoining Government Land, Kau







DRAWING TITLE		DATE	FIGURE NO.	SCALE AND ORIENTATION
TREE SURVEY PHOTO RECORD		MAY 2024		
		DRAWN	JOB TITLE	
		TL		or Permission Under linance (Cap. 131) fo
I I	CHECKED RH	Development including Flats and Minor Relaxation of Plot Restriction in "Comprehensiv		
		APPROVED	1	in S.D.4 and Adjoini
		CY	Wa Keng, Kv	,

LEGEND



der Section 16 of the Town I) for Proposed Comprehensive Retail and Community Facilities Ratio and Building Height Development Area" Zone at pining Government Land, Kau



T140 - *Ligustrum sinense* 山指甲 (Fell)



T141 - Sterculia lanceolata 假蘋婆

DRAWING TITLE	DATE	FIGURE NO.	SCALE AND ORIENTATION	
TREE SURVEY PHOTO RECORD	MAY 2024			
	DRAWN	JOB TITLE		
	TL		or Permission Under S linance (Cap. 131) for	
	CHECKED RH	Development including Flats, R and Minor Relaxation of Plot Ra Restriction in "Comprehensive I		
	APPROVED		in S.D.4 and Adjoinin	
	CY	Wa Keng, Kwai Chung		
		TREE SURVEY PHOTO RECORD MAY 2024 DRAWN TL CHECKED RH APPROVED	TREE SURVEY PHOTO RECORD MAY 2024 DRAWN TL Application fo Planning Orc CHECKED RH APPROVED APPROVED MAY 2024 DRAWN JOB TITLE Application fo Planning Orc Restriction in Various Lots	

LEGEND

Under Section 16 of the Town 31) for Proposed Comprehensive s, Retail and Community Facilities t Ratio and Building Height ve Development Area" Zone at djoining Government Land, Kau



T142 - Mallotus paniculatus 白楸 (Fell)



T144 - Broussonetia papyrifera 構樹

LEGEND	DRAWING TITLE		DATE	FIGURE NO.	SCALE AND ORIEN
	TREE SURVE	PHOTO RECORD	MAY 2024		
			DRAWN	JOB TITLE	
			TL		or Permission U linance (Cap. 13
			CHECKED		t including Flats
			RH	and Minor Re	elaxation of Plot
			APPROVED		"Comprehensiv
			APPHOVED		in S.D.4 and Ad
			CY	Wa Keng, Ky	vai Chung

Under Section 16 of the Town 131) for Proposed Comprehensive tts, Retail and Community Facilities lot Ratio and Building Height sive Development Area" Zone at Adjoining Government Land, Kau



T145 - Sterculia lanceolata 假蘋婆 (Fell)



T146 - Sterculia lanceolata 假蘋婆

MAY 2024 DRAWN JOB TITLE Application for Permission Under Section 16 of the Town Planning Ordinance (Cap. 131) for Proposed Comprehensive Development including Flats, Retail and Community Facilities and Minor Relaxation of Plot Ratio and Building Height Restriction in "Comprehensive Development Area" Zone at Various Lots in S.D.4 and Adjoining Government Land, Kau Wa Keng, Kwai Chung TL CHECKED RH APPROVED CY

LEGEND



T147 - Ficus variegata 青果榕 (Fell)



LEGEND	DRAWING TITLE		DATE	FIGURE NO.	SCALE AND ORIENTATIO
	TREE SURVEY	PHOTO RECORD	MAY 2024		
			DRAWN	JOB TITLE	
			TL		or Permission Unde dinance (Cap. 131)
			CHECKED RH	Developmen and Minor R	t including Flats, Re elaxation of Plot Ra "Comprehensive [
			APPROVED		in S.D.4 and Adjoir
			CY	Wa Keng, Ky	

der Section 16 of the Town) for Proposed Comprehensive Retail and Community Facilities Ratio and Building Height Development Area" Zone at ining Government Land, Kau



T149 - *Ficus variegata* 青果榕 (Fell)

LEGEND



 DRAWING TITLE TREE SURVEY PHOTO RECORD
 DATE MAY 2024
 FIGURE NO.
 SCALE AND ORIENTATION


 DRAWN
 JOB TITLE TL
 DRAWN
 JOB TITLE TL
 Application for Permission Under Section 16 of the Town Planning Ordinance (Cap. 131) for Proposed Comprehensive OHECKED

 OHECKED
 OHECKED
 Development including Flats, Retail and Community Facilities and Minor Relaxation of Plot Ratio and Building Height RH

 APPROVED
 APPROVED
 Restriction in "Comprehensive Development Area" Zone at Various Lots in S.D.4 and Adjoining Government Land, Kau CY

T150 - Ficus microcarpa 細葉榕


(Fell)



Crown



T151 - *Mallotus paniculatus* 白楸 (Retain)



Trunk Base

Trunk

DRAWING TITLE		DATE	FIGURE NO.	SCALE AND ORIENTA	
TREE SURVEY	PHOTO RECORD	MAY 2024			
		DRAWN	JOB TITLE		
		TL		or Permission Und linance (Cap. 131	
		CHECKED RH	Development including Fla and Minor Relaxation of P Restriction in "Compreher		
		APPROVED		in S.D.4 and Adjo	
		CY	Wa Keng, Kwai Chung		

Trunk

LEGEND



Under Section 16 of the Town 131) for Proposed Comprehensive s, Retail and Community Facilities of Ratio and Building Height ive Development Area" Zone at djoining Government Land, Kau




T153 - Leucaena leucocephala 銀合歡 (Fell)



T155 - Macaranga tanarius 血桐 (Fell)



T154 - Leucaena leucocephala 銀合歡 (Fell)



T156 - Leucaena leucocephala 銀合歡 (Fell)





(Fell)Trunk

TREE SURVEY PHOTO RECORD



A CALCULAR DATA		PLAN WINT PROBABLY (STREET			
	DATE	FIGURE NO.	SCALE AND ORIENTAT		
	MAY 2024				
	DRAWN	JOB TITLE			
	TL	Application for Permission I Planning Ordinance (Cap. 1			
	CHECKED RH	Development including Flats and Minor Relaxation of Plo Restriction in "Comprehensi			
	APPROVED		in S.D.4 and Adjo		
	CY	Wa Keng, Kv	vai Chung		

LEGEND

(Fell)Crown



(Fell)Trunk Base



Inder Section 16 of the Town 31) for Proposed Comprehensive , Retail and Community Facilities t Ratio and Building Height ve Development Area" Zone at djoining Government Land, Kau



1AT004 - *Artocarpus heterophyllus* 菠蘿蜜 (Fell)



1AT006 - *Clausena lansium* 黄皮 (Fell)



1AT005 - Artocarpus heterophyllus 菠蘿蜜 (Fell)



1AT007 - *Clausena lansium* 黄皮 (Fell)



1AT009 - *Dimocarpus longan* 龍眼 (Fell)



			A SEPARATION OF A SEAL		
	DRAWING TITLE		DATE	FIGURE NO.	SCALE AND ORIENTA
	TREE SURVEY	PHOTO RECORD	MAY 2024		
			DRAWN	JOB TITLE	
			TL	1	or Permission Un dinance (Cap. 131
		CHECKED RH	Developmen and Minor R	t including Flats, l elaxation of Plot F "Comprehensive	
			APPROVED CY		in S.D.4 and Adjo
				I manifelity, IN	nai onaliy

LEGEND

1AT008 - *Citrus maxima* 柚子 (Fell)



1AT010 - *Clausena lansium* 黄皮 (Fell)



Under Section 16 of the Town 131) for Proposed Comprehensive ts, Retail and Community Facilities ot Ratio and Building Height sive Development Area" Zone at Adjoining Government Land, Kau



1AT011 - Dimocarpus longan 龍眼 (Fell)

LEGEND

1AT014 - Dimocarpus longan 龍眼 (Fell)



DRAWING TITLE DATE FIGURE NO. SCALE AND ORIENTATION MAY 2024 TREE SURVEY PHOTO RECORD DRAWN JOB TITLE Job TITLE Application for Permission Under Section 16 of the Town Planning Ordinance (Cap. 131) for Proposed Comprehensive Development including Flats, Retail and Community Facilities and Minor Relaxation of Plot Ratio and Building Height Restriction in "Comprehensive Development Area" Zone at Various Lots in S.D.4 and Adjoining Government Land, Kau Wa Keng, Kwai Chung TL CHECKED RH APPROVED CY

1AT015 - Dimocarpus longan 龍眼



ARUP

1AT016 - *Dimocarpus longan* 龍眼 (Fell)



1AT017 - Clausena lansium 黃皮


EGEND	DRAWING TITLE		DATE	FIGURE NO.	SCALE AND ORIENT
	TREE SURVEY	PHOTO RECORD	MAY 2024		
			DRAWN	JOB TITLE	
					or Permission Ur linance (Cap. 13
			CHECKED RH	Development and Minor Re	t including Flats, elaxation of Plot "Comprehensiv
					in S.D.4 and Adj
				Wa Keng, Kw	



Under Section 16 of the Town 31) for Proposed Comprehensive s, Retail and Community Facilities t Ratio and Building Height ive Development Area" Zone at djoining Government Land, Kau

ARUP

1AT018 - Dimocarpus longan 龍眼 (Fell)



DRAWING TITLE		DATE	FIGURE NO.	SCALE AND ORIENTATIO	
TREE SURVEY PHOTO RECORD		MAY 2024			
		DRAWN	JOB TITLE		
		TL		or Permission Under linance (Cap. 131) f	
		CHECKED RH	Development including Flats, Re and Minor Relaxation of Plot Rat Restriction in "Comprehensive D		
		APPROVED	Various Lots in S.D.4 and Ad Wa Keng, Kwai Chung		
		CY			

1AT019 - Averrhoa carambola 楊桃

(Fell)

LEGEND


1AT020 - *Ficus microcarpa* 細葉榕 (Fell)



der Section 16 of the Town 1) for Proposed Comprehensive Retail and Community Facilities Ratio and Building Height 9 Development Area" Zone at bining Government Land, Kau



1AT022 - Mangifera indica 芒果 (Fell)



1AT023 - *Dimocarpus longan* 龍眼 (Fell)





DRAWING TITLE LEGEND TREE SURVEY PHOTO RECORD Job TITLE Application for Permission Under Section 16 of the Town Planning Ordinance (Cap. 131) for Proposed Comprehensive Development including Flats, Retail and Community Facilities and Minor Relaxation of Plot Ratio and Building Height Restriction in "Comprehensive Development Area" Zone at Various Lots in S.D.4 and Adjoining Government Land, Kau Wa Keng, Kwai Chung TL CHECKED RH APPROVED CY



1AT025 - *Dimocarpus longan* 龍眼 (Fell)




1AT026 - Litchi chinensis 荔枝

(Fell)

	DRAWING TITLE		DATE	FIGURE NO.	SCALE AND ORIENTAT	
	TREE SURVEY	PHOTO RECORD	MAY 2024			
			DRAWN	JOB TITLE		
			TL	Application for Permission Uno Planning Ordinance (Cap. 131		
			RH	Development including Flats, F and Minor Relaxation of Plot R Restriction in "Comprehensive		
		APPROVED	Various Lots in S.D.4 and Adj			
			CY	Wa Keng, Kwai Chung	wai Chung	


LEGEND



Under Section 16 of the Town 31) for Proposed Comprehensive s, Retail and Community Facilities t Ratio and Building Height ive Development Area" Zone at djoining Government Land, Kau



1AT027 - *Clausena lansium* 黄皮 (Fell)



1AT028 - *Artocarpus heterophyllus* 菠蘿蜜 (Fell)



Trunk

DRAWING TITLE	DATE	FIGURE NO.	SCALE AND ORIENT	
	MAY 2024	HOULE NO.	COALE AND ONIEN	
	DRAWN	JOB TITLE Application for Permission U Planning Ordinance (Cap. 13		
	TL			
	CHECKED RH	Development including Flats, and Minor Relaxation of Plot		
	APPROVED	Various Lots in S.D.4 and		
	CY	Wa Keng, Kwai Chung	,	

LEGEND

Trunk Base

NTATION

Under Section 16 of the Town 131) for Proposed Comprehensive tts, Retail and Community Facilities lot Ratio and Building Height sive Development Area" Zone at Adjoining Government Land, Kau

