Section 12A Rezoning Application - Request for Amendment to the approved Lung Yeuk Tau and Kwan Tei South Outline Zoning Plan No. S/NE-LYT/19 from "Residential (Group C)" Zone and "Agriculture" Zone to (Residential (Group A) 2" Zone at Various Lots in D.D. 83 and Adjoining Government Land, Lung Yeuk Tau, New Territories (Y/NE-LYT/16)	Ref.: ADCL/PLG-10248/L006

Enclosure |6

Replacement pages of revised Visual Impact Assessment

7.8 Viewpoint 7 – Footbridge (to the East of the Site) along Castle Peak Road – Lung Yeuk Tau

Visual Composition

7.8.1 VP 7 was taken on elevated footbridge across Castle Peak Road to the west of the Site. VSRs at this VP are occasional passer-by. VSRs at this VP has a panoramic sky view and ridgeline of Pat Sin Leng Country Park. The Proposed Development and the planned housing development could be view behind the existing village houses and roadside greenery along Castle Peak Road and it will become a new and major visual element.

Visual Obstruction

7.8.2 The Proposed Development sits beside the planned residential development and the existing housing buildings. The Proposed Development would change the openness of the sky to a certain extent and would screen off some planned housing development. As observed in **Figure 8**, The sky view and ridgeline of Tai Leng Pei will be affected and the visual openness will be reduced.

Effect on Public Viewers

7.8.3 Their visual sensitivity is considered **Medium** as VSRs at this VP only involve a transient stay. The residential blocks will be exposed to this VSR. This visual change brought about by the proposed development would be **Moderate** as the visual openness will be affected.

Effect on Visual Resources

7.8.4 The overall skyline and openness of sky of the surrounding area will be moderately affected by the Proposed Development. Some of the planned residential development would be screened off by the Proposed Development. In this regard, there will be **moderate** visual change to the public viewers and thus the visual impact is considered to be **moderately adverse**.

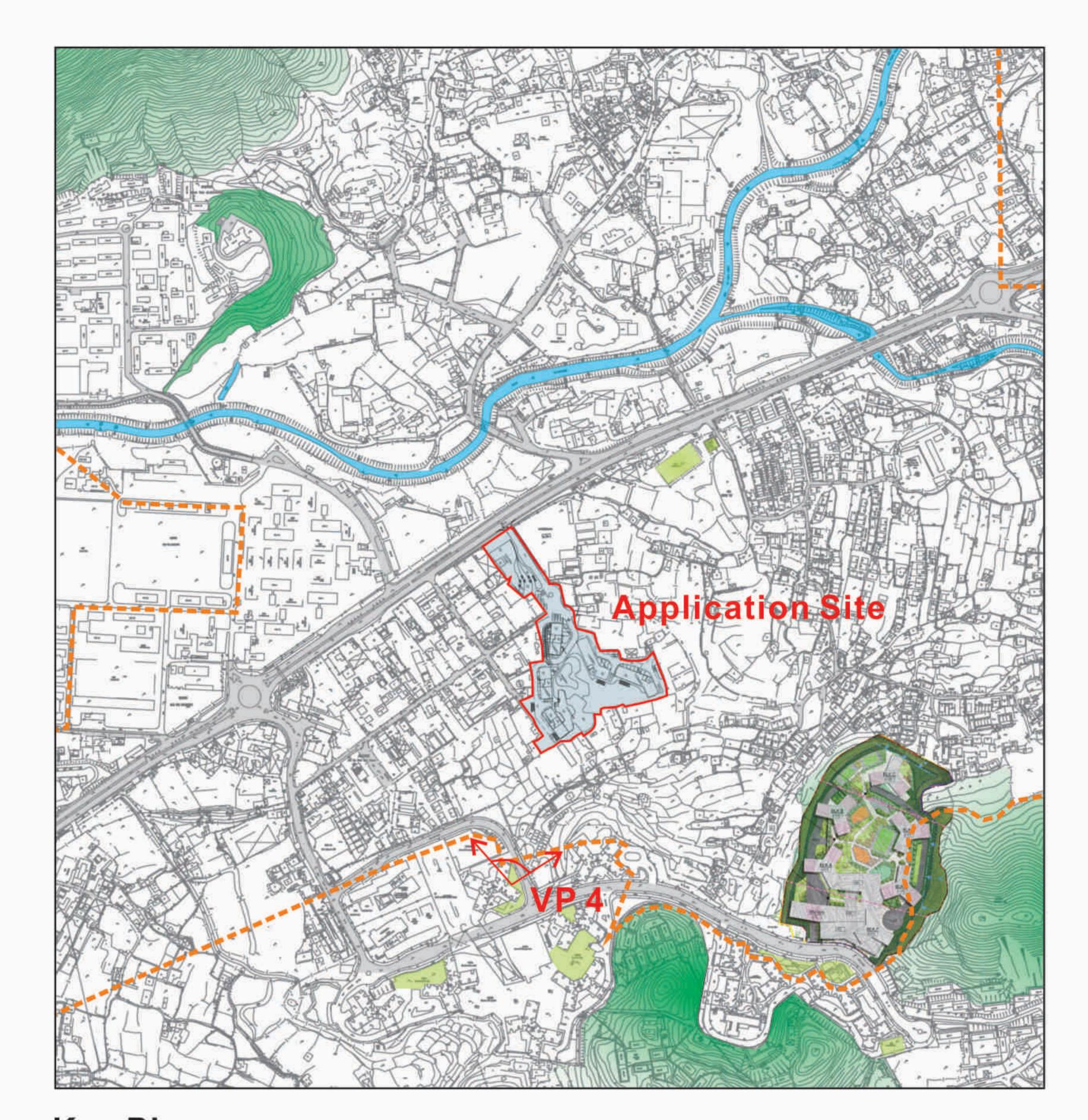


VP 1: Siu Hang Tsuen Sitting Out Area



VP 2: Lung Yuek Tau San Wai Children Playground

REVISION 校訂	DESCRIPTION 内容摘要	DRAWN 繪圖	DATE 日期	CHECKED 審核	APPROVED 審 批	DO NOT SCALE FROM THIS DRAWING 勿按圖量比例			COPYRIGHT RESERVED 保留版權
A	GENERAL AMENDMENT	CADD	16/08/2023	ANK	TEL	PROJECT 工程項目 PROPOSED COMPREHENSIVE RESIDENTIAL AND COMMERCIAL DEVELOPMENT AT VARIOUS LOTS IN D.D.83 AND ADJOINING GOVERNMENT LAND, LUNG YUEK TAU, N.T. DRAWING TITLE 圖紙名稱 Unsuitable Selected Viewing Points (VP 1 and VP 2) for VIA	DATE 日期 DEC 2022 REVISION 校訂 A DRAWING NUMBER 圖號	DESIGNED 設計 TEL DRAWN 繪圖 CAD CHECKED 審核 TEL APPROVED 審批	Landos
						LANDSCAPE PLANNING, DESIGN AN FLAT A, 17/F, SHUN PONT COMMERCIAL BUILDING, 5 — 11 THOMSON ROAD, WAI O	FIGURE 3 LANDES LIMITED 景藝設計有限公司 ND CONSTRUCTION 景観規劃及設計,景観建築 CHAI, HONG KONG 香港灣仔譚臣道5-11號信邦商業大廈17樓A室 SIMILE 2868 2203 電話:(ハ五二) ニハベハ 零九八零 傳真:(TEL (八五二) 二/ベハ 二二零三	CAD FILENAME : FIGURE 3



Key Plan

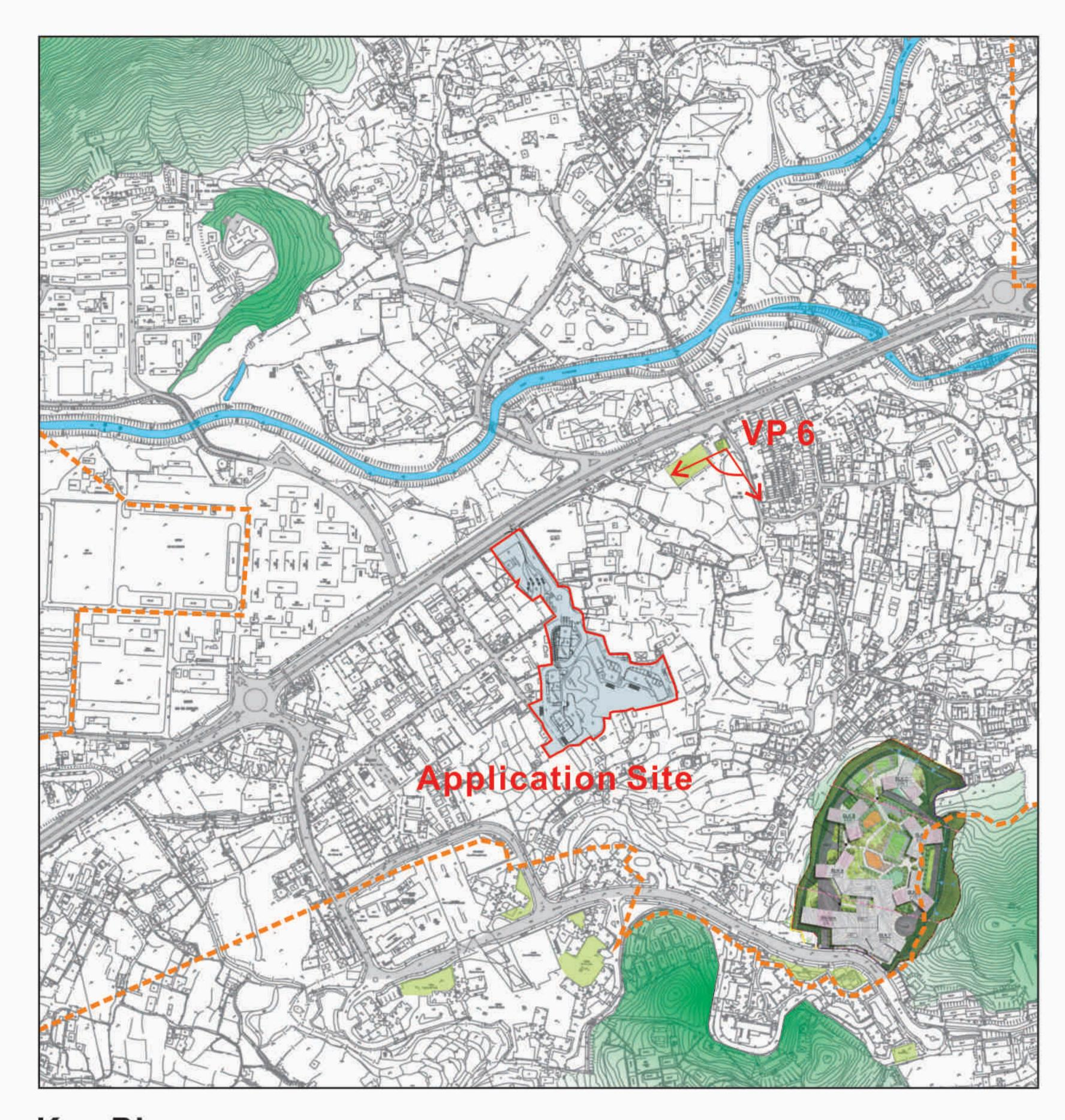


VP 4: View looking towards the Subject Site from Amenity Area at Queen Hill Estate (Existing Situation)




VP 4: View looking towards the Subject Site from Amenity Area at Queen Hill Estate (with Proposed Scheme)

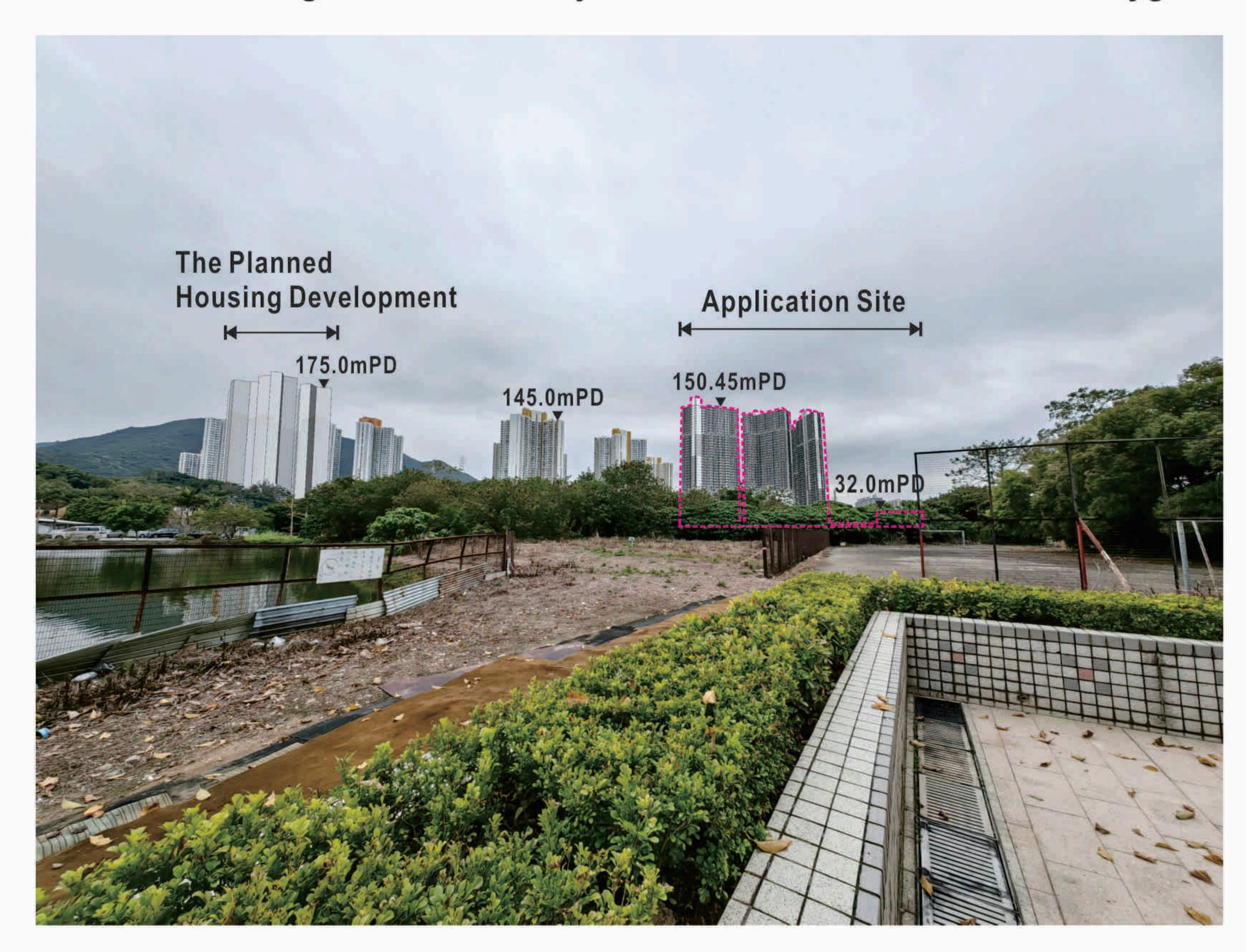
REVISION 校訂	DESCRIPTION 内容摘要	DRAWN 繪圖	DATE 日期	CHECKED 審核	APPROVED 審 批	DO NOT SCALE FROM THIS DRAWING 勿按圖量比例			COPYRIGHT RESERVED 保留版權	
A	GENERALAMENDMENT	CADD	12/06/2023	ANK	TEL	PROJECT 工程項目 PROPOSED COMPREHENSIVE RESIDENTIAL AND COMMERCIAL DEVELOPMENT AT VARIOUS LOTS IN D.D.83 AND ADJOINING GOVERNMENT LAND, LUNG YUEK TAU, N.T.	SCALE 比例	DESIGNED 設計 TEL		
В	GENERALAMENDMENT	CADD	16/08/2023	ANK	TEL	GOVERNMENT LAND, LUNG YUEK TAU, N.T.	DEC 2022	DRAWN 繪圖 CAD		
						DRAWING TITLE 圖紙名稱 Viewpoint 4: Amenity Area at Queen Hill Estate	REVISION 校訂 B	CHECKED 審核 TEL	es	
						Tionpoint in Fundamy Fundament account in Education	DRAWING NUMBER 圖號 FIGURE 5	APPROVED 審 批 TEL		
						LANDES LIMITED 景藝設計有限公司 LANDSCAPE PLANNING, DESIGN AND CONSTRUCTION 景觀規劃及設計,景觀建築 FLAT A, 17/F, SHUN PONT COMMERCIAL BUILDING, 5 — 11 THOMSON ROAD, WAI CHAI, HONG KONG 香港灣仔譚臣道5—11號信邦商業大廈17樓A室				
						TELEPHONE 2868 0980 FA	ACSIMILE 2868 2203 電話:(ハ五二) ニハベハ 零九八零 傳	真:(/\五二) ニハベ\ 二二零三	CAD FILENAME: FIGURE 5	



Key Plan

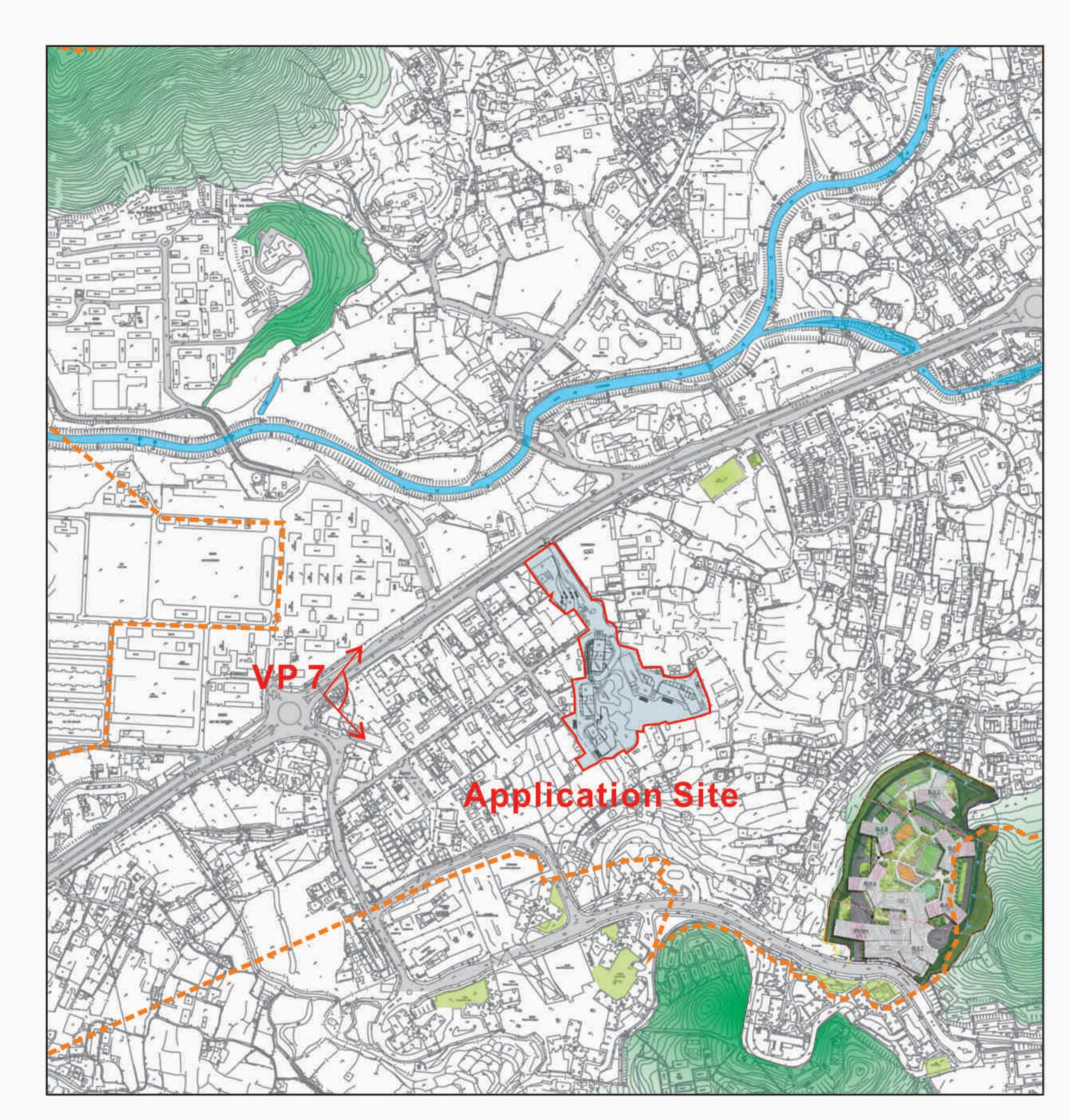


VP 6: View looking towards the Subject Site from Kwan Tei Children Playground (Existing Situation)




VP 6: View looking towards the Subject Site from Kwan Tei Children Playground (with Proposed Scheme)

REVISION 校訂	DESCRIPTION 内容摘要	DRAWN 繪圖	DATE 日期	CHECKED 審核	APPROVED 審批	DO NOT SCALE FROM THIS DRAWING 勿按圖量比例			COPYRIGHT RESERVED 保留版權	
A	GENERALAMENDMENT	CADD	12/06/2023	ANK	TEL	PROJECT 工程項目 PROPOSED COMPREHENSIVE RESIDENTIAL AND COMMERCIAL DEVELOPMENT AT VARIOUS LOTS IN D.D.83 AND ADJOINING GOVERNMENT LAND, LUNG YUEK TAU, N.T.	SCALE 比例	DESIGNED 設計 TEL		
В	GENERALAMENDMENT	CADD	16/08/2023	ANK	TEL	GOVERNMENT LAND, LUNG YUEK TAU, N.T.	DEC 2022	DRAWN 繪圖 CAD		
						DRAWING TITLE 圖紙名稱	REVISION_校訂	CHECKED 審核		
						Viewpoint 6: Kwan Tei Children Playground	B DRAWING NUMBER 圖號	ートし APPROVED 審 批		
							FIGURE 7	TEL		
						LANDES LIMITED 景藝設計有限公司 LANDSCAPE PLANNING, DESIGN AND CONSTRUCTION 景觀規劃及設計,景觀建築 FLAT A, 17/F, SHUN PONT COMMERCIAL BUILDING, 5 — 11 THOMSON ROAD, WAI CHAI, HONG KONG 香港灣仔譚臣道5—11號信邦商業大廈17樓A室				
						TELEPHONE 2868 0980 FACSIMILE 2868 2203 電話: (ハ五二) ニハベハ 零九八零 傳真: (ハ五二) ニハベハ ニニ零三 CAD FILENAME: FIGURE				



Key Plan



VP 7: View looking towards the Subject Site from Footbridge (to the East of the Site) across Castle Peak Road - Lung Yeuk Tau (Existing Situation)



VP 7: View looking towards the Subject Site from Footbridge (to the East of the Site) across Castle Peak Road - Lung Yeuk Tau (with Proposed Scheme)

REVISION 校訂	DESCRIPTION 内容摘要	DRAWN 繪圖	DATE 日期	CHECKED 審核	APPROVED 審 批	DO NOT SCALE FROM THIS DRAWING 勿按圖量比例			COPYRIGHT RESERVED 保留版權
A	GENERALAMENDMENT	CADD	12/06/2023	ANK	TEL	PROJECT 工程項目 PROPOSED COMPREHENSIVE RESIDENTIAL AND COMMERCIAL DEVELOPMENT AT VARIOUS LOTS IN D.D.83 AND ADJOINING GOVERNMENT LAND, LUNG YUEK TAU, N.T.	SCALE 比例	DESIGNED 設計 TFL	:1
В	GENERALAMENDMENT	CADD	16/08/2023	ANK	TEL	GOVERNMENT LAND, LUNG YUEK TAU, N.T.	DEC 2022	DRAWN 繪圖 CAD	an -
						DRAWING TITLE 圖紙名稱 Viewpoint 7: Footbridge (to the East of the Site) across Castle Peak Road - Lung Yeuk Tau	REVISION 校訂	CHECKED 審核 TEL APPROVED 審批 TEL	
						LANDSCAPE PLANNING, DESIGN AND CO FLAT A, 17/F, SHUN PONT COMMERCIAL BUILDING, 5 - 11 THOMSON ROAD, WAI CHAI, I	DES LIMITED 景藝設計有限公司 NSTRUCTION 景觀規劃及設計,景觀建築	=) =/\≠\\ ==₹≡	CAD FILENAME : FIGURE 8