Broad Development Parameters of the Applied Use/Development in respect of Application No. A/YL-TT/607 關乎申請編號 A/YL-TT/607 的擬議用途/發展的概括發展規範

Revised broad development parameters in view of the further information received on 24.11.2023

因應於 2023 年 11 月 24 日接獲的進一步資料而修訂的概括發展規範

Application No. 申請編號	A/YL-TT/607			
Location/address 位置/地址		Lots in D.D. 117 and Adjoining Government Land, Tai Tong, Yuen Long New Territories 新界元朗大棠丈量約份第 117 約多個地段及毗連政府土地		
Site area 地盤面積	About 約 10,0	10,072 sq. m 平方米 (Includes Government Land of about 包括政府 土地約 70 sq. m 平方米)		
Plan 圖則	Section 16 application 第 16 條申請 Draft Tai Tong Outline Zoning Plan No. S/YL-TT/19 大棠分區計劃大綱草圖編號 S/YL-TT/19			
	Further information received 接獲進一步資料 Draft Tai Tong Outline Zoning Plan No. S/YL-TT/19 大棠分區計劃大綱草圖編號 S/YL-TT/19			
Zoning 地帶	Section 16 application 第 16 條申請 "Agriculture", "Open Storage" and "Green Belt" 「農業」、「露天貯物」及「綠化地帶」			
	Further information received 接獲進一步資料 "Agriculture" and "Open Storage" 「農業」及「露天貯物」			
Type of Application 申請類別	Temporary Use/Development in Rural Areas for a Period of 3 Years 位於鄉郊地區的臨時用途/發展為期 3 年			
Applied use/ development 申請用途/發展	Proposed Temporary Place for Recreation, Sports or Culture, Shop and Services for a Period of 3 Years and Associated Filling of Land 擬議臨時康體文娛場所、商店及服務行業(為期 3 年)及相關的填土工程			
Gross floor area and/or plot ratio 總樓面面積及/ 或地積比率		sq. m 平方米	Plot ratio 地積比率	
	Domestic 住用	-	-	
	Non-domestic 非住用	About 約 2,746	About 約 0.27	
No. of block 幢數	Domestic 住用	-		
	Non-domestic	28		

	非住用			
Building height/ No. of storeys 建築物高度/層數	Domestic	-	m	米
	住用	-	mP	PD 米(主水平基準上)
		-	Storey(s) 層	
	Non-domestic 非住用	2.5 - 6	m米	
		-	mPD 米(主水平基準上)	
		1	Storey(s) 層	
Site coverage 上蓋面積		About 約 27%		
No. of parking spaces	Total no. of vehicle spaces 停車位總數 Private Car Parking Spaces 私家車車位			25
and loading /				
unloading spaces				25
停車位及上落客貨				
車位數目	T 1			
	Total no. of vehicle loading/unloading bays/lay-bys			3
	上落客貨車位/停車處總數			
	Light Goods Vehicle Spaces 輕型貨車車位			1
	Light Bus Spaces 小型巴士車位			2
		, -		_

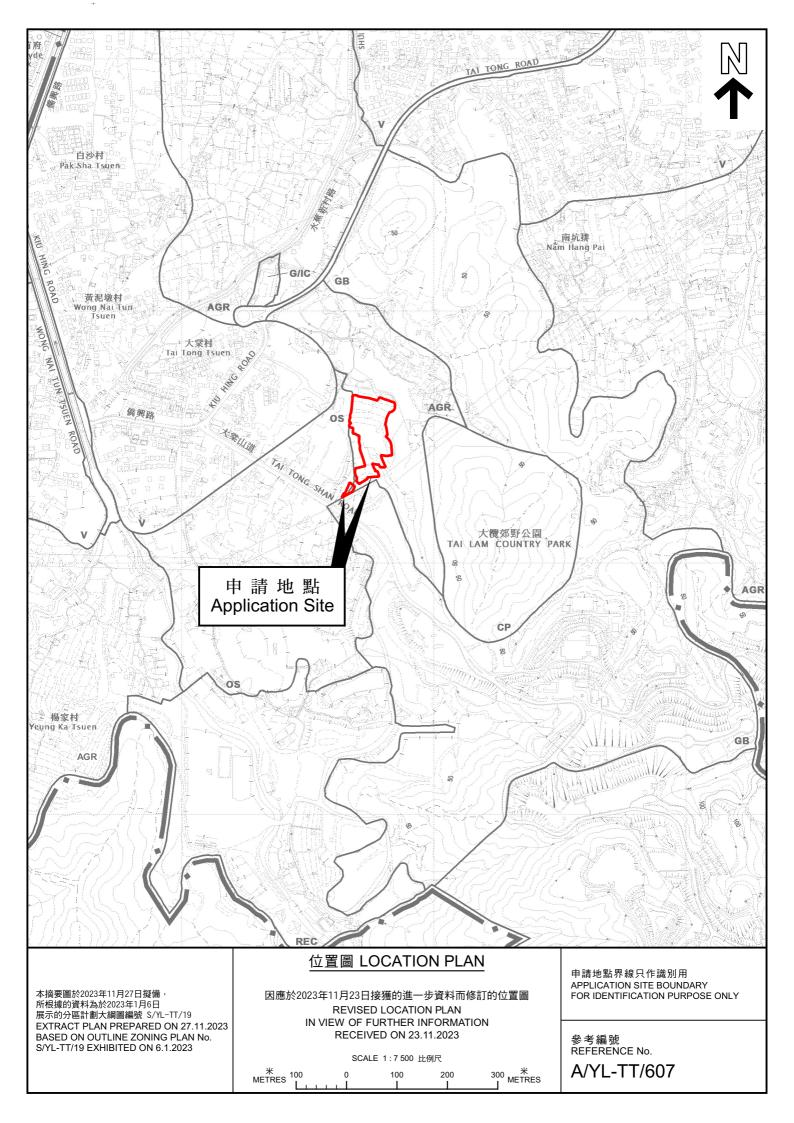
^{*} 有關資料是為方便市民大眾參考而提供。對於所載資料在使用上的問題及文義上的歧異,城市規劃委員會概不負責。若有任何疑問,應查閱申請人提交的文件。

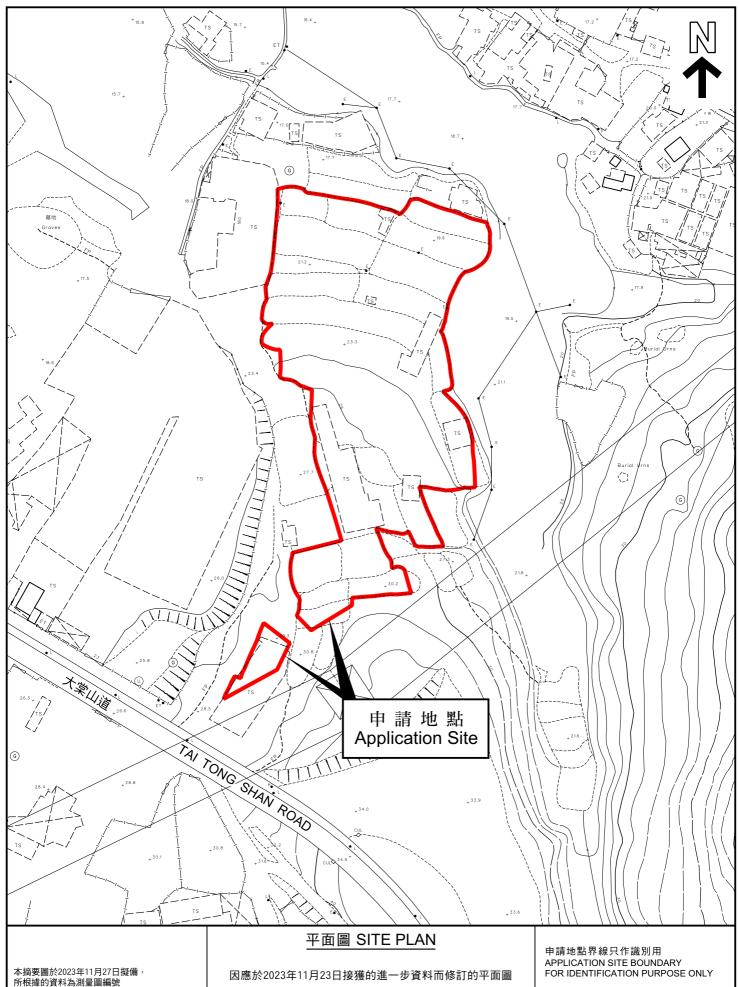
The information is provided for easy reference of the general public. Under no circumstances will the Town Planning Board accept any liabilities for the use of the information nor any inaccuracies or discrepancies of the information provided. In case of doubt, reference should always be made to the submission of the applicant.

Submitted Plans, Drawings and Documents 提交的圖則、繪圖及文件		
	Chinese	English
	中文	英文
Plans and Drawings 圖則及繪圖		
Master layout plan(s)/Layout plan(s) 總綱發展藍圖/布局設計圖		✓
Block plan(s) 樓宇位置圖		
Floor plan(s) 樓宇平面圖		
Sectional plan(s) 截視圖		
Elevation(s) 立視圖		
Photomontage(s) showing the proposed development 顯示擬議發展的合成照片		
Master landscape plan(s)/Landscape plan(s) 園境設計總圖/園境設計圖		
Others (please specify) 其他(請註明)		✓
Fire services installations proposal 消防裝置建議圖		
Lot index plan 地段索引圖		
Site paving plan 地盤填土圖		
Swept path analysis 車輛路徑分析		
Tree preservation and landscape proposal 樹木保護及景觀建議		
Reports 報告書		
Planning Statement / Justifications 規劃綱領 / 理據		
Environmental assessment (noise, air and/or water pollutions) 環境評估 (噪音、空		
氣及/或水的污染)		
Traffic impact assessment (on vehicles) 就車輛的交通影響評估		
Traffic impact assessment (on pedestrians) 就行人的交通影響評估		
Visual impact assessment 視覺影響評估		
Landscape impact assessment 景觀影響評估		
Tree Survey 樹木調査		
Geotechnical impact assessment 土力影響評估		
Drainage impact assessment 排水影響評估		
Sewerage impact assessment 排污影響評估		
Risk Assessment 風險評估		
Others (please specify) 其他(請註明)		
Note: May insert more than one「✔」. 註:可在多於一個方格內加上「✔」號		

Note: The information in the Gist of Application above is provided by the applicant for easy reference of the general public. Under no circumstances will the Town Planning Board accept any liabilities for the use of the information nor any inaccuracies or discrepancies of the information provided. In case of doubt, reference should always be made to the submission of the applicant.

註: 上述申請摘要的資料是由申請人提供以方便市民大眾參考。對於所載資料在使用上的問題及文義上的歧異,城市規劃委員會概不負責。若有任何疑問,應查閱申請人提交的文件。





本摘要圖於2023年11月27日擬備, 所根據的資料為測量圖編號 6-NW-24B、24D、25A 及 25C EXTRACT PLAN PREPARED ON 27.11.2023 BASED ON SURVEY SHEETS No. 6-NW-24B, 24D, 25A & 25C

REVISED SITE PLAN
IN VIEW OF FURTHER INFORMATION
RECEIVED ON 23.11.2023

參考編號 REFERENCE No.

A/YL-TT/607

申請編號 Application No.: A/YL-TT/607

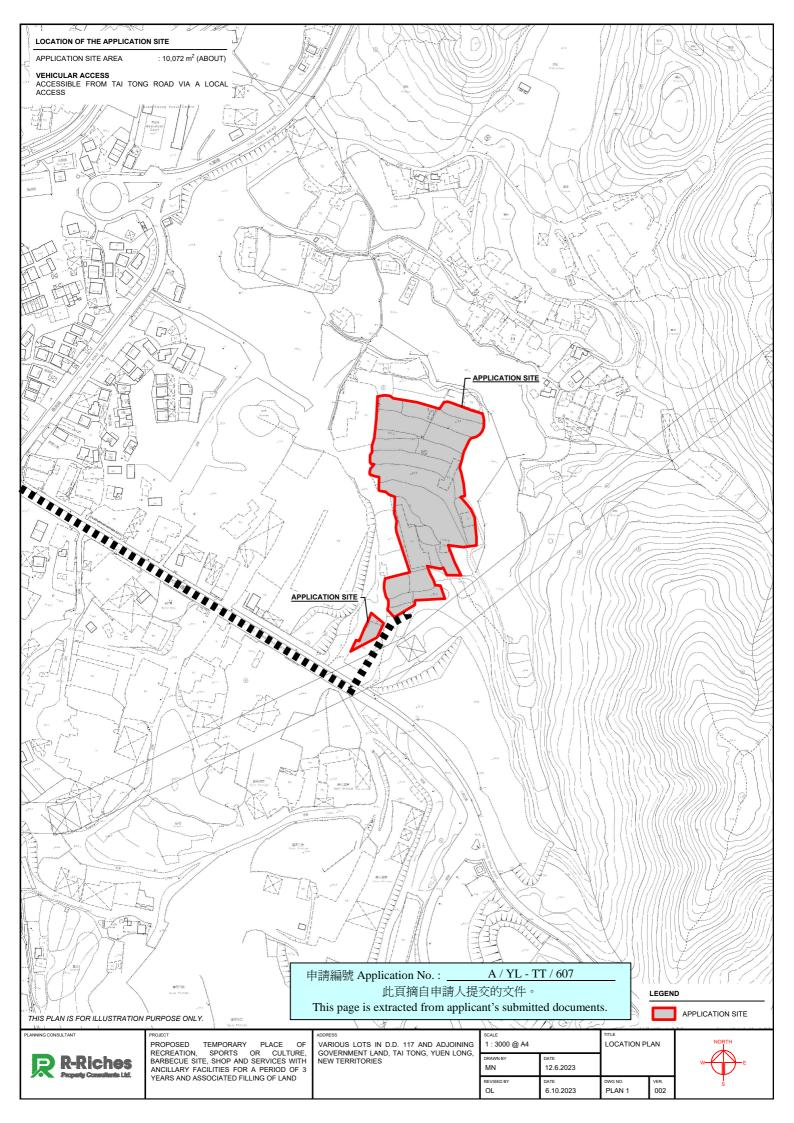
備註 Remarks

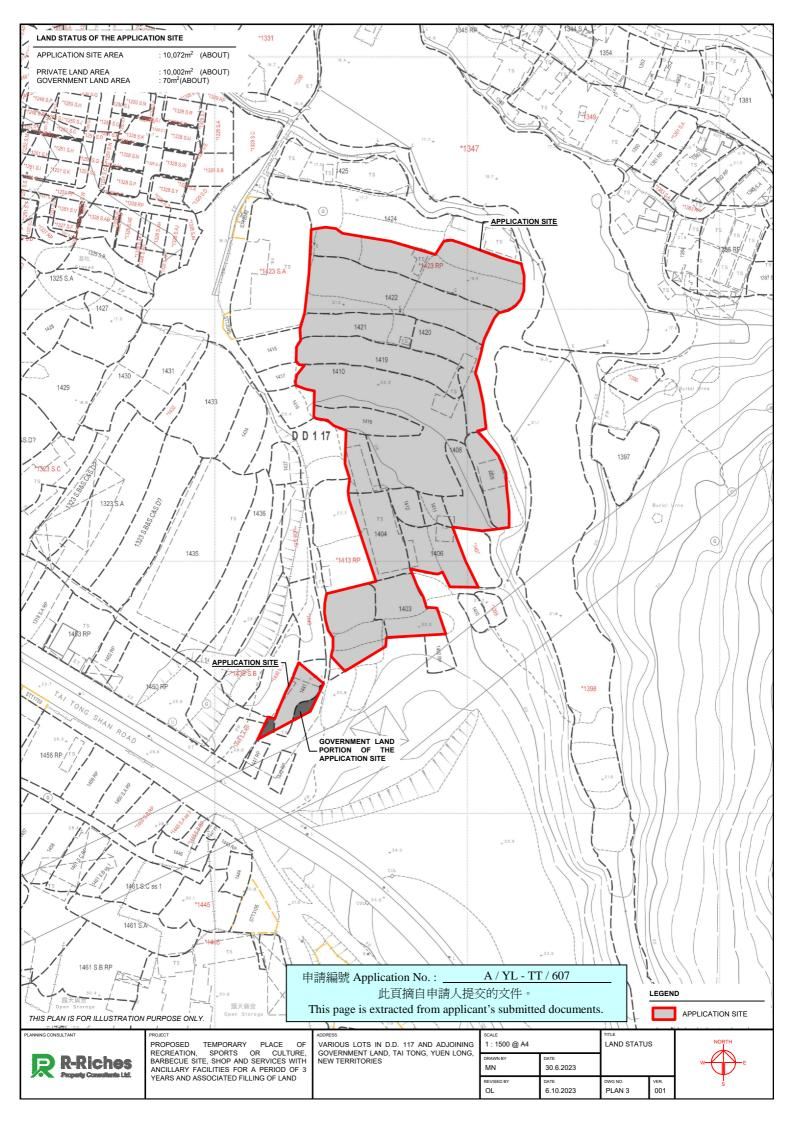
申請人更改申請地點界線,回應部門的意見,及提交經修訂的建議書和圖則。

The applicant revised site boundary and submitted responses to departmental comments and relevant revised proposals and plans.

有關資料是為方便市民大眾參考而提供。對於所載資料在使用上的問題及文義上的歧異,城市規劃委員會概不負責。若有任何疑問,應查閱申請人提交的文件。

The information is provided for easy reference of the general public. Under no circumstances will the Town Planning Board accept any liabilities for the use of the information nor any inaccuracies or discrepancies of the information provided. In case of doubt, reference should always be made to the submission of the applicant.





A / YL - TT / 607 **DEVELOPMENT PARAMETERS** 申請編號 Application No.: _ APPLICATION SITE AREA COVERED AREA UNCOVERED AREA : 10,072 m² : 2,746 m² : 7,326 m² (ABOUT) (ABOUT) (ABOUT) 此頁摘自申請人提交的文件。 This page is extracted from applicant's submitted documents. NO. OF STRUCTURE DOMESTIC GFA NON-DOMESTIC GFA TOTAL GFA : 28 : NOT APPLICABLE (ABOUT) (ABOUT) : 2,746 m² : 2,746 m² BUILDING HEIGHT NO. OF STOREY : 2.5 m - 6 m : 1 (ABOUT) B24 CHILDREN PLAYING AREA ⊕ <u>B23</u> ⊕ B22 <u>B21</u> CHILDREN PLAYING AREA APPLICATION SITE B28 B20 B26 CHILDREN PLAYING AREA B25 B19 B18 **B**9 **B**7 B17 B6 <u>B5</u> CHILDREN PLAYING AREA B15 B16 B14 **B**3 <u>B11</u> B10 **APPLICATION SITE** INGRESS / EGRESS 5 m (ABOUT)(W) PEDESTRIAN ENTRANCE / EXIT 3 m (ABOUT)(W) LEGEND APPLICATION SITE STRUCTURE (ENCLOSED) PARKING AND LOADING / UNLOADING PROVISIONS STRUCTURE (SHED STRUCTURE) NO. OF PRIVATE CAR PARKING SPACE DIMENSION OF PARKING SPACE : 2.5m (W) X 5 m (L) PARKING SPACE (PC) NO. OF L/UL SPACE FOR MINIBUS L/UL SPACE (MB) : 2 : 3 m (W) X 8 m (L) DIMENSION OF L/UL SPACE L/UL SPACE (LGV) NO. OF L/UL SPACE FOR LIGHT GOODS VEHICLE DIMENSION OF L/UL SPACE : 1 : 3.5 m (W) X 7 m (L) INGRESS / EGRESS VARIOUS LOTS IN D.D. 117 AND ADJOINING GOVERNMENT LAND, TAI TONG, YUEN LONG, NEW TERRITORIES LAYOUT PLAN (1/2) 1 : 1000 @ A4 PROPOSED TEMPORARY PLACE OF RECREATION, SPORTS OR CULTURE, BARBECUE SITE, SHOP AND SERVICES WITH ANCILLARY FACILITIES FOR A PERIOD OF 3 YEARS AND ASSOCIATED FILLING OF LAND **R-Riches** 30.6.2023 20.11.2023 PLAN 4 002 OL

申請編號 Application No.: _____ A / YL - TT / 607

此頁摘自申請人提交的文件。

This page is extracted from applicant's submitted documents.

STRUCTURE	USE	COVERED AREA	GFA	BUILDING HEIGHT
B1 B2 B3 B4 B5	STORAGE OF TOOLS RECEPTION AND SHOP AND SERVICES RAIN SHELTER FOR BBQ ACTIVITIES COVERED CHILDREN PLAYING AREA RAIN SHELTER	137 m ² (ABOUT) 205 m ² (ABOUT) 215 m ² (ABOUT) 104 m ² (ABOUT) 22 m ² (ABOUT)	137 m ² (ABOUT) 205 m ² (ABOUT) 215 m ² (ABOUT) 104 m ² (ABOUT) 22 m ² (ABOUT)	4 m (ABOUT)(1-STOREY) 3.5 m (ABOUT)(1-STOREY) 3.5 m (ABOUT)(1-STOREY) 3.5 m (ABOUT)(1-STOREY) 3 m (ABOUT)(1-STOREY)
B6 B7 B8 B9 B10	PORTABLE TOILET RAIN SHELTER FOR BBQ ACTIVITIES PORTABLE TOILET RAIN SHELTER FOR BBQ ACTIVITIES STORAGE OF TOOLS	9 m ² (ABOUT) 96 m ² (ABOUT) 9 m ² (ABOUT) 108 m ² (ABOUT) 43 m ² (ABOUT)	9 m ² (ABOUT) 96 m ² (ABOUT) 9 m ² (ABOUT) 108 m ² (ABOUT) 43 m ² (ABOUT)	2.5 m (ABOUT)(1-STOREY) 3.5 m (ABOUT)(1-STOREY) 2.5 m (ABOUT)(1-STOREY) 3.5 m (ABOUT)(1-STOREY) 3 m (ABOUT)(1-STOREY)
B11 B12 B13 B14 B15	GUARD HOUSE RAIN SHELTER FOR BBQ ACTIVITIES RAIN SHELTER FOR BBQ ACTIVITIES PORTABLE TOILET RAIN SHELTER FOR BBQ ACTIVITIES	5 m ² (ABOUT) 86 m ² (ABOUT) 223 m ² (ABOUT) 4 m ² (ABOUT) 173 m ² (ABOUT)	5 m ² (ABOUT) 86 m ² (ABOUT) 223 m ² (ABOUT) 4 m ² (ABOUT) 173 m ² (ABOUT)	2.5 m (ABOUT)(1-STOREY) 3.5 m (ABOUT)(1-STOREY) 3.5 m (ABOUT)(1-STOREY) 2.5 m (ABOUT)(1-STOREY) 3.5 m (ABOUT)(1-STOREY)
B16 B17 B18 B19	STORAGE OF TOOLS AND BBQ PITS RAIN SHELTER FOR BBQ ACTIVITIES RAIN SHELTER FOR BBQ ACTIVITIES RAIN SHELTER FOR BBQ ACTIVITIES AND RECREATIONAL ACTIVITIES STORAGE OF TOOLS	102 m ² (ABOUT) 224 m ² (ABOUT) 164 m ² (ABOUT) 88 m ² (ABOUT) 2 m ² (ABOUT)	102 m ² (ABOUT) 224 m ² (ABOUT) 164 m ² (ABOUT) 88 m ² (ABOUT) 2 m ² (ABOUT)	3.5 m (ABOUT)(1-STOREY) 3.5 m (ABOUT)(1-STOREY) 3.5 m (ABOUT)(1-STOREY) 3.5 m (ABOUT)(1-STOREY) 3 m (ABOUT)(1-STOREY)
B21 B22 B23 B24 B25	STORAGE OF TOOLS WATER TANK FOR LANDSCAPING USE WATER TANK FOR LANDSCAPING USE RAIN SHELTER FOR BBQ ACTIVITIES RAIN SHELTER FOR BBQ ACTIVITIES AND RECREATIONAL ACTIVITIES	13 m ² (ABOUT) 4 m ² (ABOUT) 4 m ² (ABOUT) 116 m ² (ABOUT) 202 m ² (ABOUT)	13 m ² (ABOUT) 4 m ² (ABOUT) 4 m ² (ABOUT) 116 m ² (ABOUT) 202 m ² (ABOUT)	3 m (ABOUT)(1-STOREY) 6 m (ABOUT)(1-STOREY) 6 m (ABOUT)(1-STOREY) 3.5 m (ABOUT)(1-STOREY) 3.5 m (ABOUT)(1-STOREY)
B26 B27	RAIN SHELTER FOR BBQ ACTIVITIES AND RECREATIONAL ACTIVITIES RAIN SHELTER FOR BBQ ACTIVITIES	213 m ² (ABOUT) 96 m ² (ABOUT)	213 m ² (ABOUT) 96 m ² (ABOUT)	3.5 m (ABOUT)(1-STOREY) 3.5 m (ABOUT)(1-STOREY)
B28	AND RECREATIONAL ACTIVITIES RAIN SHELTER FOR BBQ ACTIVITIES AND RECREATIONAL ACTIVITIES	79 m ² (ABOUT)	79 m ² (ABOUT)	3.5 m (ABOUT)(1-STOREY)

TOTAL <u>2,746 m² (ABOUT)</u> <u>2,746 m² (ABOUT)</u>

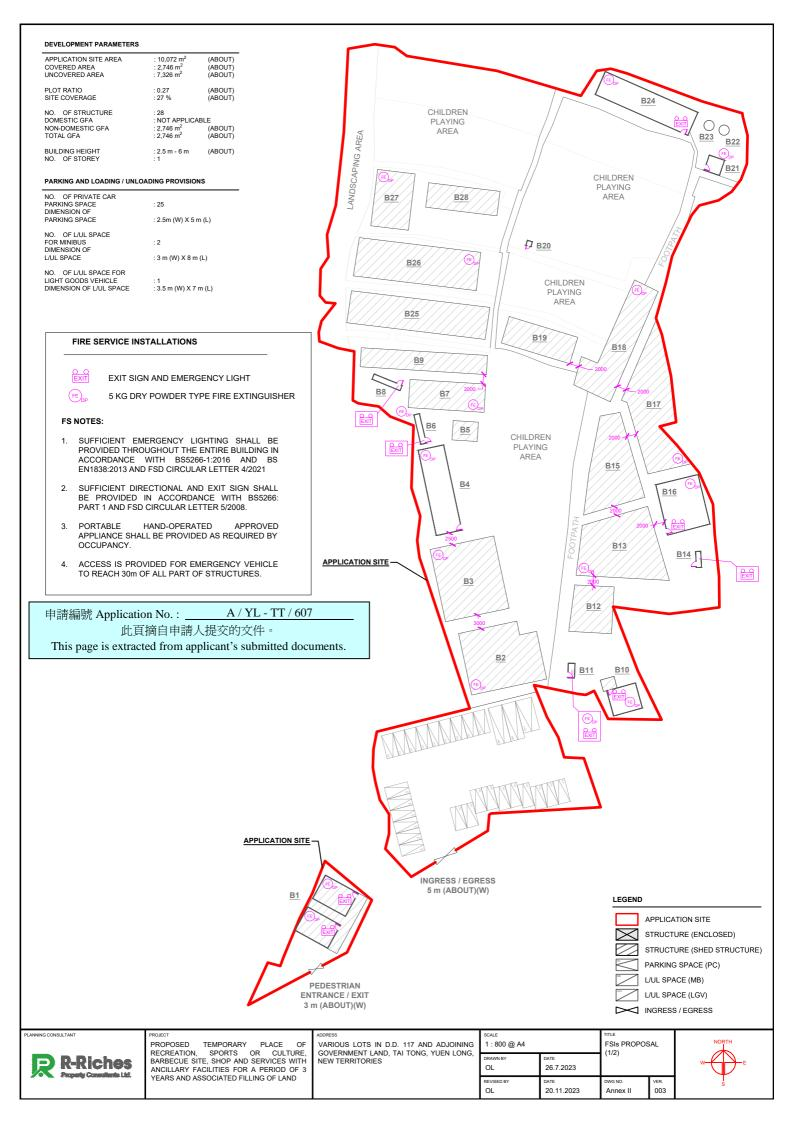


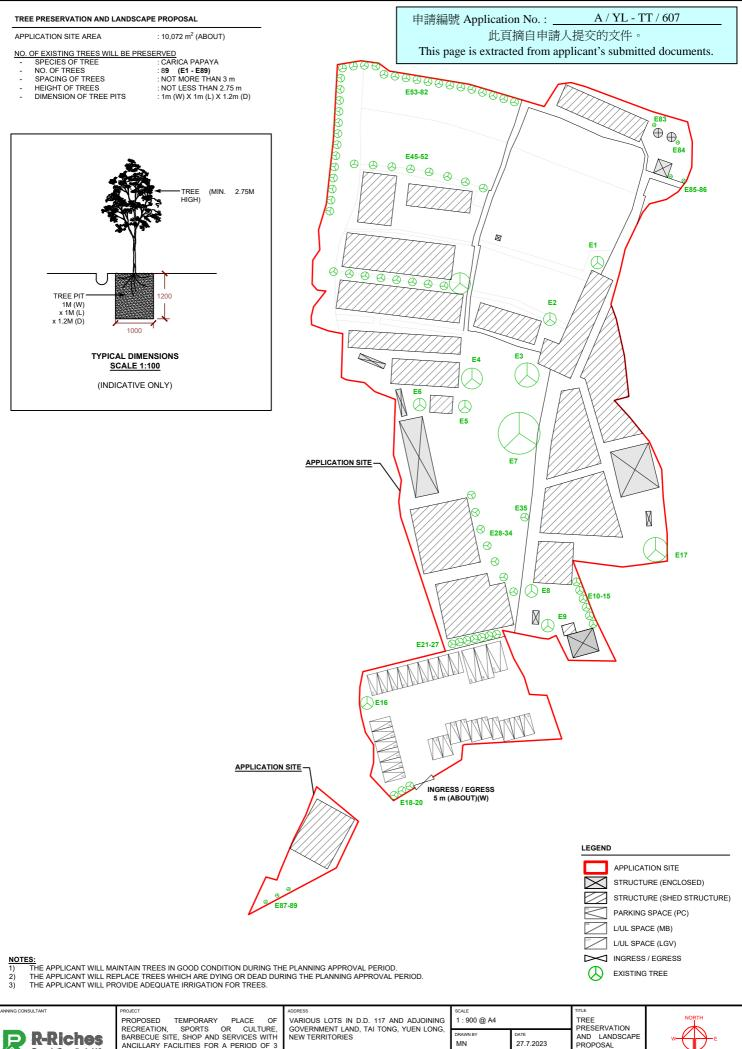
PROJECT TEMPORARY PLACE OF RECREATION, SPORTS OR CULTURE, BARBECUE SITE, SHOP AND SERVICES WITH ANCILLARY FACILITIES FOR A PERIOD OF 3 YEARS AND ASSOCIATED FILLING OF LAND

VARIOUS LOTS IN D.D. 117 AND ADJOINING GOVERNMENT LAND, TAI TONG, YUEN LONG, NEW TERRITORIES

SCALE		TITLE		
-	LAYOUT PLAN (2/2)			
DRAWN BY	DATE	(2/2)		
MN	5.7.2023			
REVISED BY	DATE	DWG NO.	VER.	
OL	6.10.2023	PLAN 5	002	ı

PAVED RATIO OF THE APPLICATION SITE APPLICATION SITE AREA : 10,072m2 (ABOUT) HARD-PAVED AREA DEPTH OF LAND FILLING SOILED GROUND / LAWN AREA : 4,954 m² (ABOUT) : NOT MORE THAN 0.2m : 4,030 m² (ABOUT) : CIRCULATION AREA : CONCRETE : SITE FORMATION OF STRUCTURES, CHILDREN PLAYING AREA MATERIAL OF LAND FILLING USE AREA COVERED BY GRAVEL USE : 1,088 m² (ABOUT) : PARKING SPACES. AND CIRCULATION SPACE LOADING / UNLOADING SPACES AND CIRCULATION AREA EXISTING SITE LEVELS : +19.6 mPD - +30.2 mPD (ABOUT) *THE APPLICANT WILL STRICTLY FOLLOW THE PROPOSED SCHEME NO FURTHER FILLING WILL BE CARRIED OUT AT THE SITE. LAWN / SOILED GROUND AREA CHILDREN PLAYING AREA CANDSCAPING AREA CHILDREN PLAYING AREA HARD-PAVED AREA SITE FORMATION OF STRUCTURES BARBECUE AREA CIRCULATION SPACE CHILDREN PLAYING AREA HARD-PAVED AREA HARD-PAVED AREA CIRCULATION AREA SITE FORMATION OF STRUCTURES BARBECUE AREA CIRCULATION SPACE CHILDREN AREA LAWN / SOILED GROUND AREA **APPLICATION SITE** CHILDREN PLAYING AREA HARD-PAVED AREA HARD-PAVED AREA SITE FORMATION OF STRUCTURES BARBECUE AREA CIRCULATION SPACE SITE FORMATION OF STRUCTURES BARBECUE AREA CIRCULATION SPACE AREA COVERED BY GRAVEL PARKING SPACE LOADING / UNLOADING SPACE CIRCULATION AREA A / YL - TT / 607 申請編號 Application No.: APPLICATION SITE 此頁摘自申請人提交的文件。 This page is extracted from applicant's submitted documents. LAWN / SOILED GROUND AREA CIRCULATION AREA LEGEND APPLICATION SITE VARIOUS LOTS IN D.D. 117 AND ADJOINING 1 : 1000 @ A4 FILLING OF LAND PROPOSED TEMPORARY PLACE OF RECREATION, SPORTS OR CULTURE, BARBECUE SITE, SHOP AND SERVICES WITH ANCILLARY FACILITIES FOR A PERIOD OF 3 YEARS AND ASSOCIATED FILLING OF LAND GOVERNMENT LAND, TAI TONG, YUEN LONG, NEW TERRITORIES **R-Riches** 10.7.2023 23.11.2023 004 PLAN 6 OL







PROPOSED TEMPORARY PLACE OF RECREATION, SPORTS OR CULTURE, BARBECUE SITE, SHOP AND SERVICES WITH ANCILLARY FACILITIES FOR A PERIOD OF 3 YEARS AND ASSOCIATED FILLING OF LAND

cale 1:900 @ A4	TREE PRESERVATION		Ī	
RAWN BY MN	27.7.2023	AND LANDSCAPE PROPOSAL		
EVISED BY	DATE 20.11.2023	DWG NO. Annex III	VER. 003	l

